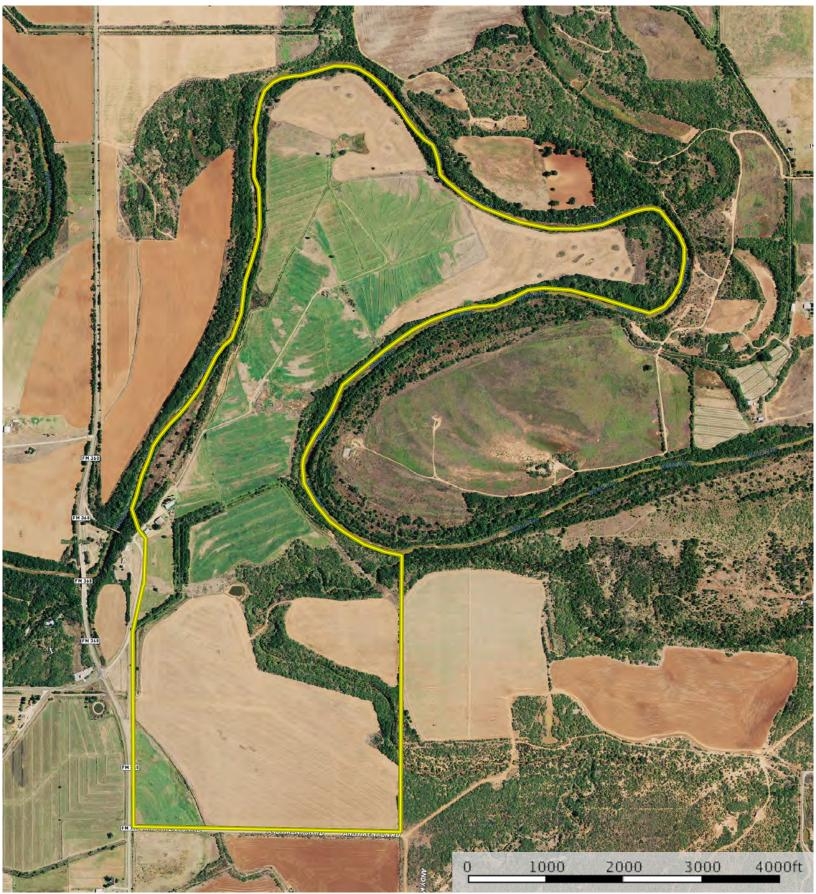


P.O. Box 9121 Wichita Falls, TX 76308



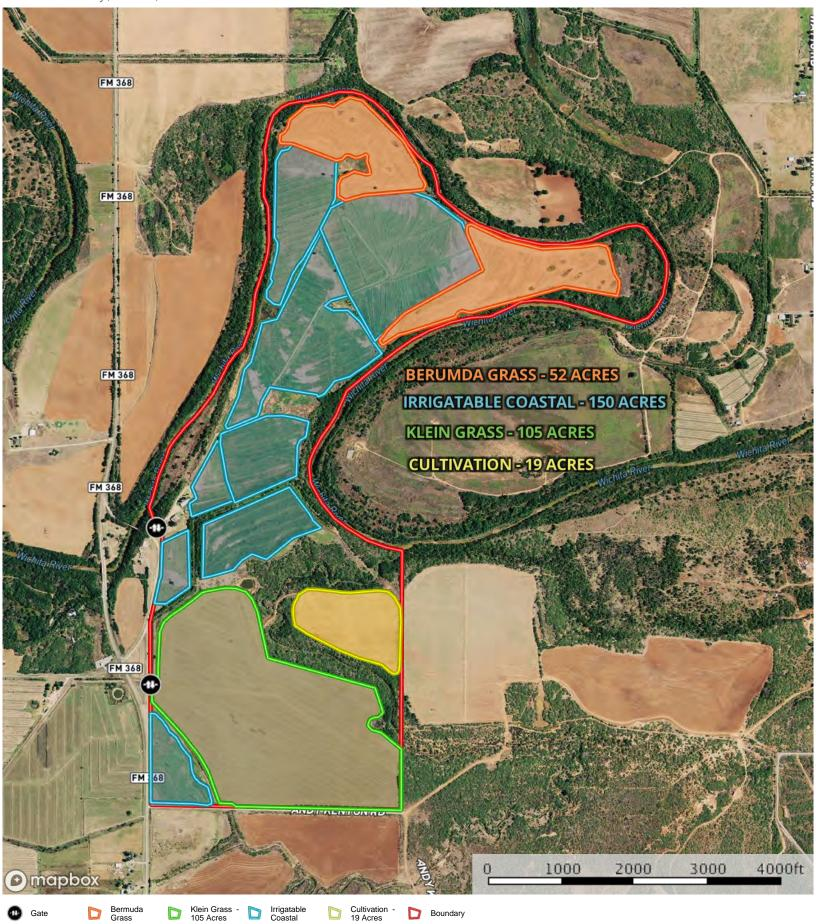
The information contained herein was obtained from sources deemed to be reliable. MapRight Services makes no warranties or guarantees as to the completeness or accuracy thereof.







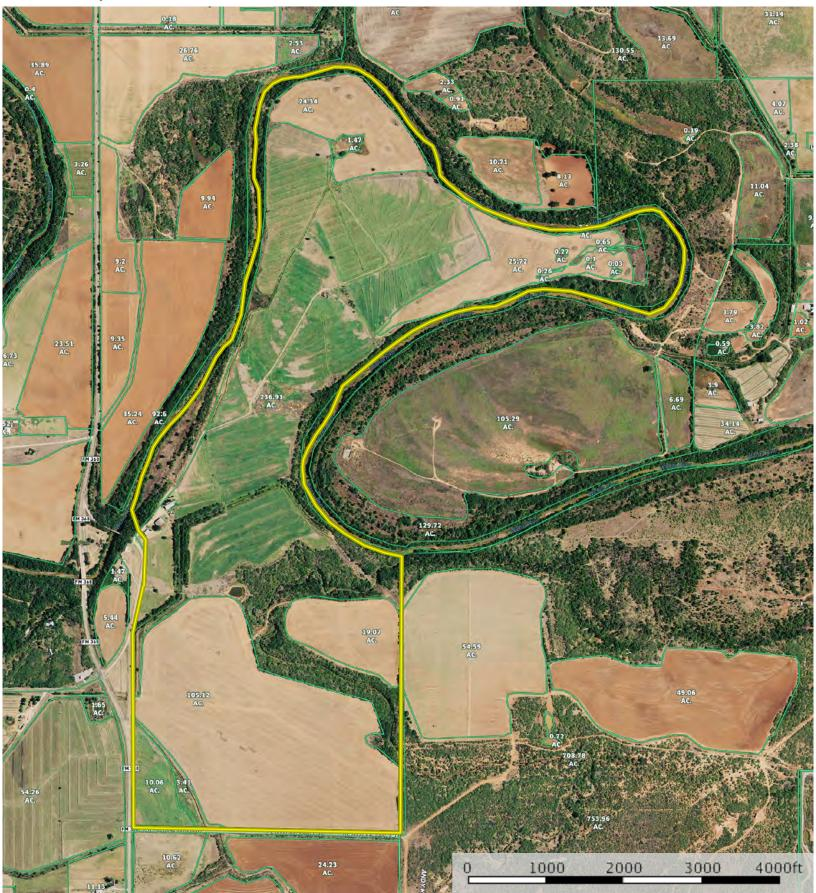




**Stephen Turner** P: 940-636-7039

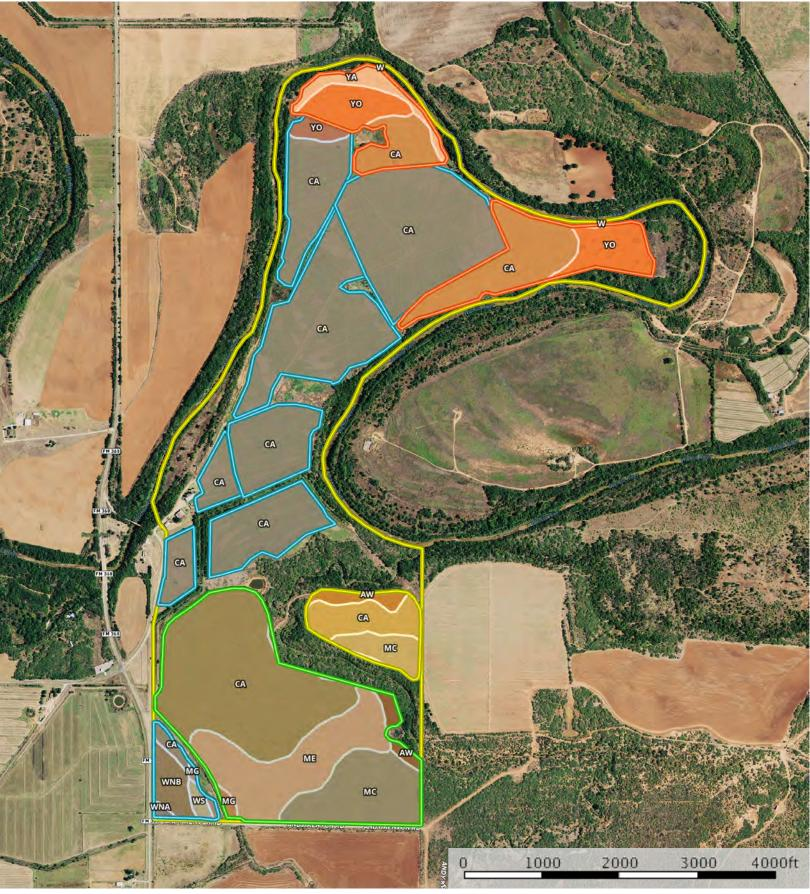












Bermuda Discrete Alexandre Cultivation - Grass - 52 Discrete Coastal - Discrete Coastal - Discrete Coastal -



## |D All Polygons 328.1 ac

SOIL CODE	SOIL DESCRIPTION	ACRES	%	CAP
Са	Clairemont silt loam, moist, 0 to 1 percent slopes, occasionally flooded	232.6	70.88	2w
Yo	Yomont very fine sandy loam, moist, 0 to 1 percent slopes, occasionally flooded	20.9	6.37	3e
Ya	Westola and Yomont soils, frequently flooded	5.6	1.72	5w
W	Water	0.3	0.08	-
Aw	Wheatwood and Port soils, frequently flooded	6.2	1.9	2w
Мс	Mangum clay, 0 to 1 percent slopes, occasionally flooded	26.2	7.98	4s
Ме	Mangum-Fluvents complex, severely eroded	27.2	8.3	3s
Mg	Beckman soils	1.7	0.53	4s
Ws	Winters loam, wet	1.4	0.43	6s
WnB	Winters loam, 1 to 3 percent slopes	5.4	1.64	2e
WnA	Winters loam, 0 to 1 percent slopes	0.6	0.17	2c
TOTALS		328.1	100%	2.38

## | Trrigatable Coastal - 152 Acres 19.0 ac

SOIL CODE	SOIL DESCRIPTION	ACRES	%	CAP
Са	Clairemont silt loam, moist, 0 to 1 percent slopes, occasionally flooded	16.4	86.02	2w
Yo	Yomont very fine sandy loam, moist, 0 to 1 percent slopes, occasionally flooded	2.7	13.98	3e
TOTALS		19.0	100%	2.14

## | D Irrigatable Coastal - 152 Acres 44.0 ac

SOIL CODE	SOIL DESCRIPTION	ACRES	%	CAP
Са	Clairemont silt loam, moist, 0 to 1 percent slopes, occasionally flooded	44.0	100.0	2w
TOTALS		44.0	100%	2.0

## |D Bermuda Grass - 52 Acres 23.3 ac

SOIL CODE	SOIL DESCRIPTION	ACRES	%	CAP
Ya	Westola and Yomont soils, frequently flooded	5.6	24.19	5w
Са	Clairemont silt loam, moist, 0 to 1 percent slopes, occasionally flooded	8.7	37.36	2w
Yo	Yomont very fine sandy loam, moist, 0 to 1 percent slopes, occasionally flooded	8.9	38.33	Зе
W	Water	0.0	0.11	-
TOTALS		23.3	100%	3.11

#### Bermuda Grass - 52 Acres 29.1 ac

T

SOIL CODE	SOIL DESCRIPTION	ACRES	%	CAP
Yo	Yomont very fine sandy loam, moist, 0 to 1 percent slopes, occasionally flooded	9.3	32.06	3e
Са	Clairemont silt loam, moist, 0 to 1 percent slopes, occasionally flooded	19.6	67.15	2w
W	Water	0.2	0.79	-
TOTALS		29.1	100%	2.3

#### | D Irrigatable Coastal - 152 Acres 36.1 ac

SOIL CODE	SOIL DESCRIPTION	ACRES	%	CAP
Са	Clairemont silt loam, moist, 0 to 1 percent slopes, occasionally flooded	36.1	100.0	2w
TOTALS		36.1	100%	2.0

#### | 🗋 Irrigatable Coastal - 152 Acres 15.6 ac

SOIL CODE	SOIL DESCRIPTION	ACRES	%	CAP
Са	Clairemont silt loam, moist, 0 to 1 percent slopes, occasionally flooded	15.6	100.0	2w
TOTALS		15.6	100%	2.0

### | D Irrigatable Coastal - 152 Acres 5.1 ac

SOIL CODE	SOIL DESCRIPTION	ACRES	%	CAP
Са	Clairemont silt loam, moist, 0 to 1 percent slopes, occasionally flooded	5.1	100.0	2w
TOTALS		5.1	100%	2.0

#### | D Irrigatable Coastal - 152 Acres 5.3 ac

SOIL CODE	SOIL DESCRIPTION	ACRES	%	CAP
Са	Clairemont silt loam, moist, 0 to 1 percent slopes, occasionally flooded	5.3	100.0	2w
TOTALS		5.3	100%	2.0

### | D Irrigatable Coastal - 152 Acres 16.8 ac

SOIL CODE	SOIL DESCRIPTION	ACRES	%	CAP
Са	Clairemont silt loam, moist, 0 to 1 percent slopes, occasionally flooded	16.8	100.0	2w
TOTALS		16.8	100%	2.0

### | Cultivation - 19 Acres 18.9 ac

SOIL CODE	SOIL DESCRIPTION	ACRES	%	CAP
Aw	Wheatwood and Port soils, frequently flooded	3.3	17.63	2w

Мс	Mangum clay, 0 to 1 percent slopes, occasionally flooded	6.1	32.24	4s
Са	Clairemont silt loam, moist, 0 to 1 percent slopes, occasionally flooded	9.5	50.13	2w
TOTALS		18.9	100%	2.64

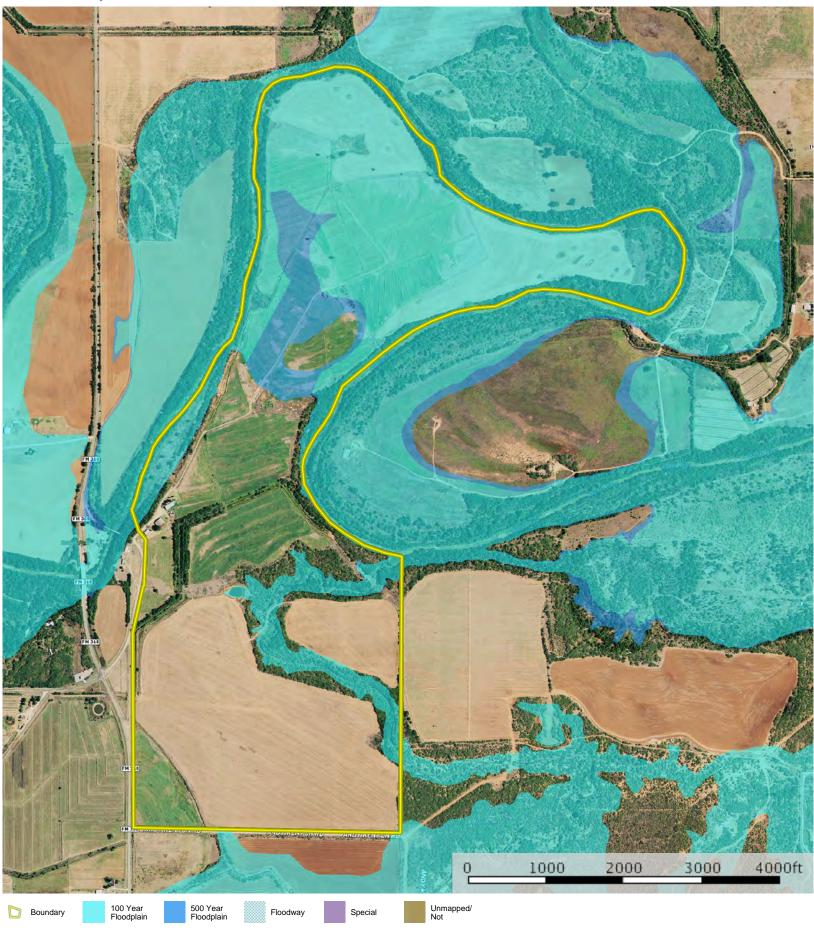
## | 🔁 Klein Grass - 105 Acres 105.2 ac

SOIL CODE	SOIL DESCRIPTION	ACRES	%	CAP
Aw	Wheatwood and Port soils, frequently flooded	2.9	2.78	2w
Мс	Mangum clay, 0 to 1 percent slopes, occasionally flooded	20.1	19.09	4s
Са	Clairemont silt loam, moist, 0 to 1 percent slopes, occasionally flooded	54.0	51.35	2w
Ме	Mangum-Fluvents complex, severely eroded	27.2	25.87	3s
Mg	Beckman soils	0.9	0.9	4s
TOTALS		105.2	100%	2.66

# | D Irrigatable Coastal - 152 Acres 9.8 ac

SOIL CODE	SOIL DESCRIPTION	ACRES	%	CAP
Са	Clairemont silt loam, moist, 0 to 1 percent slopes, occasionally flooded	1.6	16.72	2w
Ws	Winters loam, wet	1.4	14.45	6s
WnB	Winters loam, 1 to 3 percent slopes	5.4	55.11	2e
WnA	Winters loam, 0 to 1 percent slopes	0.6	5.77	2c
Mg	Beckman soils	0.8	7.94	4s
TOTALS		9.8	100%	2.74





**Stephen Turner** P: 940-636-7039

P.O. Box 9121 Wichita Falls, TX 76308











