24 Acres | CR 1425 | T-8 CR 1425 Warren, TX 75979

\$160,512 24± Acres Tyler County



MORE INFO ONLINE:

24 Acres | CR 1425 | T-8 Warren, TX / Tyler County

SUMMARY

Address CR 1425

City, State Zip Warren, TX 75979

County Tyler County

Type Undeveloped Land

Latitude / Longitude 30.6308519284 / -94.447873033

Acreage 24

Price \$160,512

Property Website

https://homelandprop.com/properties/24-acres-cr-1425-t-8



MORE INFO ONLINE:

PROPERTY DESCRIPTION

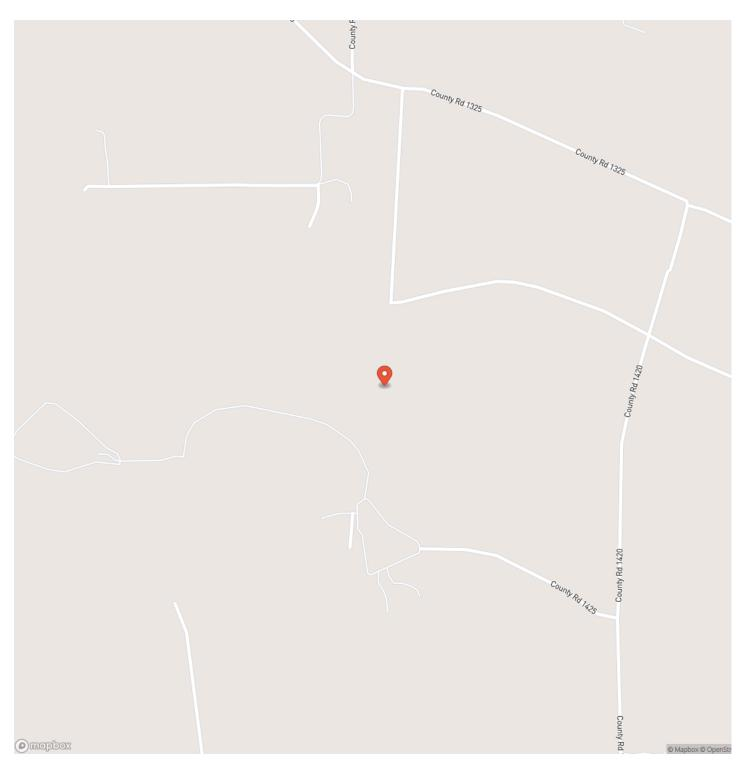
FIRST TIME open market offering for these tracts that have been historically used for forest management. Selectively thinned in managed pine trees with hardwoods in creek drains. Easily accessed on low traffic county maintained roads. Good topography and soils.

MORE INFO ONLINE:

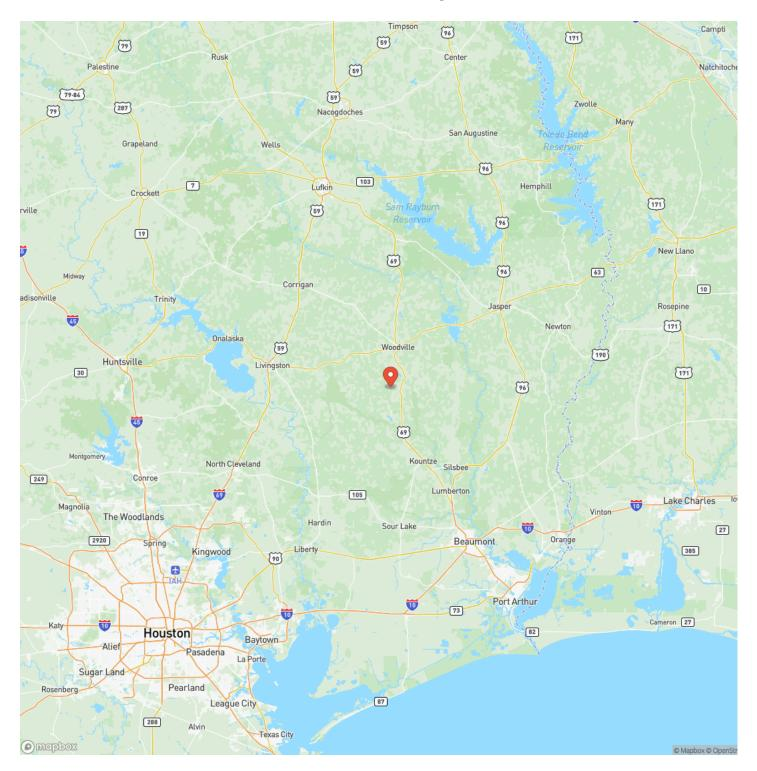


MORE INFO ONLINE:

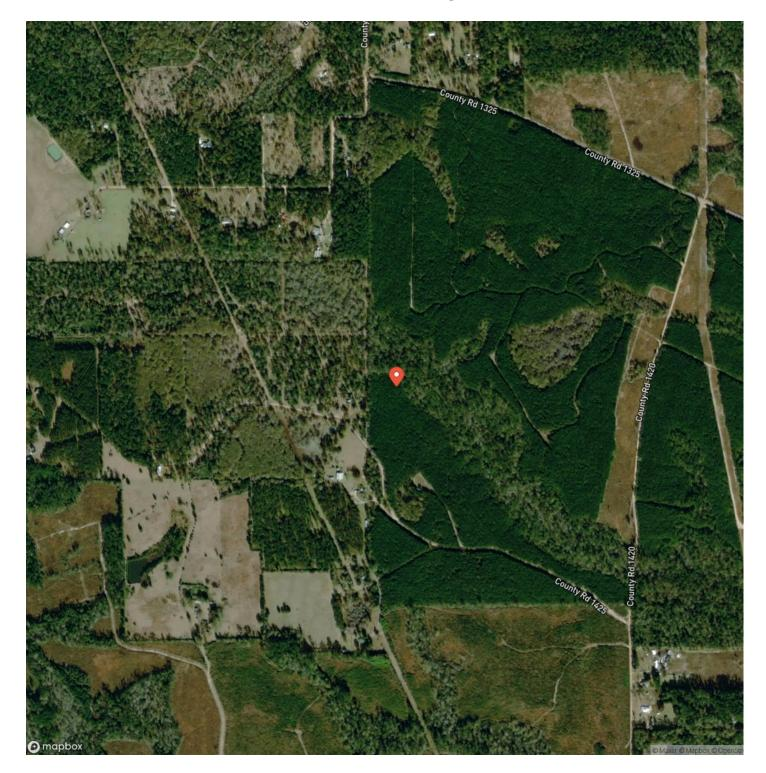
Locator Map



Locator Map



Satellite Map



LISTING REPRESENTATIVE For more information contact:



Representative Andy Flack

Mobile (936) 295-2500

Email andy@homelandprop.com

Address

City / State / Zip Huntsville, TX 77340

<u>NOTES</u>

MORE INFO ONLINE:

|--|

MORE INFO ONLINE:

DISCLAIMERS

Information in this brochure is provided solely for information purposes and does not constitute an offer to sell or advertise real estate outside the states in which broker or agent licensed. The information presented has been obtained from sources deemed to be reliable, but is not guaranteed or warranted by the agent, broker, or the sellers of these properties. This offering is subject to errors, omissions, prior sale, price change, correction or withdrawal from the market without notice. All references to age, square footage, income, expenses, acreage, carrying capacity, and land classification, etc. are approximate. Prospective buyers are chargeable with and expected to conduct their own independent investigation of the information and the property and to rely only on those results. Sellers reserve the right to accept or reject any and all offers without liability to any buyer or cooperating broker.

Maps are provided for illustration purposes only, the accuracy is not warranted. Parcels on interactive maps are not adjusted to match aerial backgrounds. This information is for reference purposes only and is not a legal document. Data maps contain errors. The seller and seller's agent are making known to all potential buyers that there may be variations between the location of the existing fence lines and the legal description of the deeded property. Seller and seller's agent make no warranties with regard to the location of the fence lines in relationship to the deeded property lines, nor does the Seller make any warranties or representations with regard to the specific acreage contained within the fenced property lines. Seller is selling the property in an "as is" condition, which includes the location of the fences as they exist. Boundaries shown on the accompanying maps are approximate, based on county parcel data. The maps are not to scale. The accuracy of the maps is not guaranteed. Prospective buyers are encouraged to verify fence lines, deeded property lines and acreages using a licensed surveyor at their own expense.

MORE INFO ONLINE:

HomeLand Properties, Inc. 1600 Normal Park Dr. Huntsville, TX 77340 (936) 295-2500 www.homelandprop.com

MORE INFO ONLINE: