
21 Acres | T-17 | Saron | CR 368A CR 368a Zavalla, TX 75980

\$138,600 21± Acres Angelina County





MORE INFO ONLINE:

SUMMARY

Address CR 368a

City, State Zip Zavalla, TX 75980

County Angelina County

Туре

Undeveloped Land, Recreational Land, Hunting Land

Latitude / Longitude 31.0754932677 / -94.4891288782

Acreage

21

Price \$138,600

Property Website

https://homelandprop.com/property/21-acres-t-17-saron-cr-368a-angelina-texas/73763/





MORE INFO ONLINE:

PROPERTY DESCRIPTION

1st time open market offering! Secluded community with low traffic securing privacy and quiet surroundings. Good county maintained roads, electricity available by extension. A good selection of sizes and trees. Good soils. Good access/frontage.


Utilities: Electricity available

School District: Zavalla ISD



MORE INFO ONLINE:

21 Acres | T-17 | Saron | CR 368A Zavalla, TX / Angelina County





MORE INFO ONLINE:

Locator Map




MORE INFO ONLINE:

Locator Map



MORE INFO ONLINE:

Satellite Map





MORE INFO ONLINE:

LISTING REPRESENTATIVE For more information contact:



Representative Andy Flack

Mobile (936) 295-2500

Email agents@homelandprop.com

Address 1600 Normal Park Dr

City / State / Zip Huntsville, TX 77340

<u>NOTES</u>



MORE INFO ONLINE:



<u>NOTES</u>

MORE INFO ONLINE:

DISCLAIMERS

Information in this brochure is provided solely for information purposes and does not constitute an offer to sell or advertise real estate outside the states in which broker or agent licensed. The information presented has been obtained from sources deemed to be reliable, but is not guaranteed or warranted by the agent, broker, or the sellers of these properties. This offering is subject to errors, omissions, prior sale, price change, correction or withdrawal from the market without notice. All references to age, square footage, income, expenses, acreage, carrying capacity, and land classification, etc. are approximate. Prospective buyers are chargeable with and expected to conduct their own independent investigation of the information and the property and to rely only on those results. Sellers reserve the right to accept or reject any and all offers without liability to any buyer or cooperating broker.

Maps are provided for illustration purposes only, the accuracy is not warranted. Parcels on interactive maps are not adjusted to match aerial backgrounds. This information is for reference purposes only and is not a legal document. Data maps contain errors. The seller and seller's agent are making known to all potential buyers that there may be variations between the location of the existing fence lines and the legal description of the deeded property. Seller and seller's agent make no warranties with regard to the location of the fence lines in relationship to the deeded property lines, nor does the Seller make any warranties or representations with regard to the specific acreage contained within the fenced property lines. Seller is selling the property in an "as is" condition, which includes the location of the fences as they exist. Boundaries shown on the accompanying maps are approximate, based on county parcel data. The maps are not to scale. The accuracy of the maps is not guaranteed. Prospective buyers are encouraged to verify fence lines, deeded property lines and acreages using a licensed surveyor at their own expense.



MORE INFO ONLINE:

HomeLand Properties, Inc. 1600 Normal Park Dr. Huntsville, TX 77340 (936) 295-2500 www.homelandprop.com



MORE INFO ONLINE: