
Cass County Illinois 136+- acre hunting property Chandlerville Rd Chandlerville, IL 62627

**\$681,450** 136.430± Acres Cass County





### <u>SUMMARY</u>

**Address** Chandlerville Rd

**City, State Zip** Chandlerville, IL 62627

County

Cass County

**Type** Hunting Land

Latitude / Longitude 40.05807 / -90.175428

Acreage

136.430

**Price** \$681,450

### **Property Website**

https://legacylandco.com/property/cass-county-illinois-136-acrehunting-property-cass-illinois/77931/









### PROPERTY DESCRIPTION

136+- acres of CRP, CREP, river timber and food plots surrounded by crop fields and rough bluff timbered hills.

#### Consistent big buck growing, easy to hunt with income!

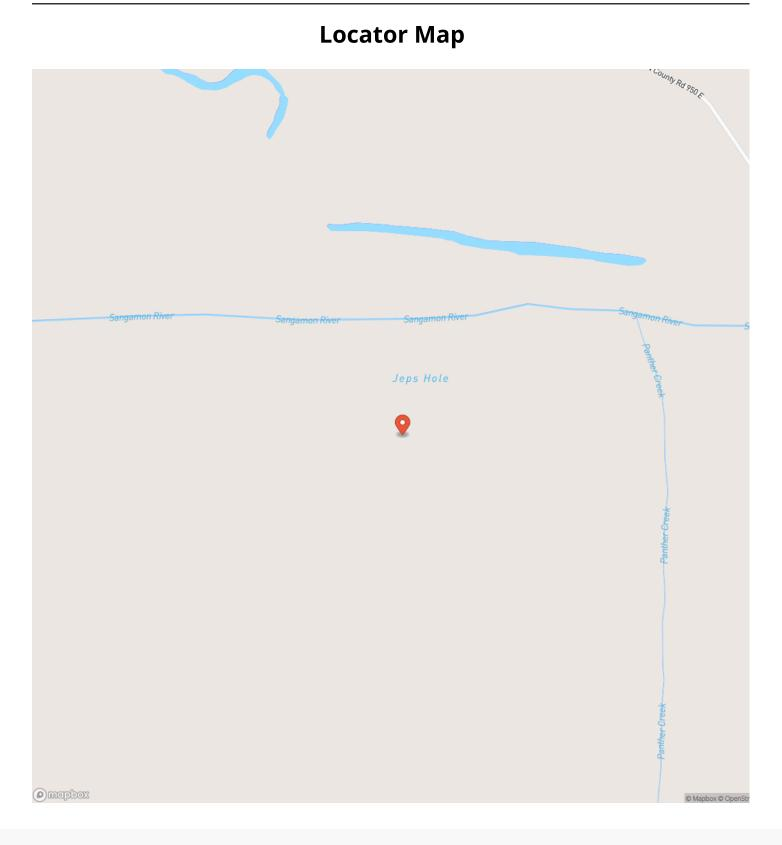
I've never seen a farm with this many different big bucks on it, ever, anywhere This is an easy place to hunt, either plant the food plots on have someone plant them for you if you dont have time, then crawl up into one of the tower blinds and wait on one of the giants to walk out. This property is 136+- acres (county papers say 136.43) of CRP \$7686 payments through 2031, a small piece of CREP, food plots and over 1.25 mile long strip of mixed hardwoods, which is some Oak, Maple, Pecan and Cottonwood trees and the Sangamon river being the north border and Panther creek on the east border. This entire area is lightly pressured, and no hunting to the east for miles. This property is under a strict management and habitat plan and by looking at the pictures, it obviously works. Grass burning, warm season grasses planted, food plots with row crop, alfalfa, ladino clover, red clover, buckwheat, chicory, Austrian winter pea, and a couple different turnips are some of what was planted for food plots. There are (5) tower blinds that will remain with the property. If you are a waterfowl hunter, there is great duck hunting on the river and there are also 2 duck ponds on the property, both can be planted and flooded. And the goose hunting is potentially amazing on this property, from September with Canadas, and specks through January, and snows and blues January through march. This is a turn key hunting property, come tour the farm and make it yours. Look at all the pictures, high deer density and great bucks! Some pictures are from previous owners and over several years. Listed at \$681,450 If you are interested in learning more about this property or taking a tour of this property, contact the Legacy Land Company listing agent Cabot Benton <u>217-371-2598</u> cbenton@legacylandco.com



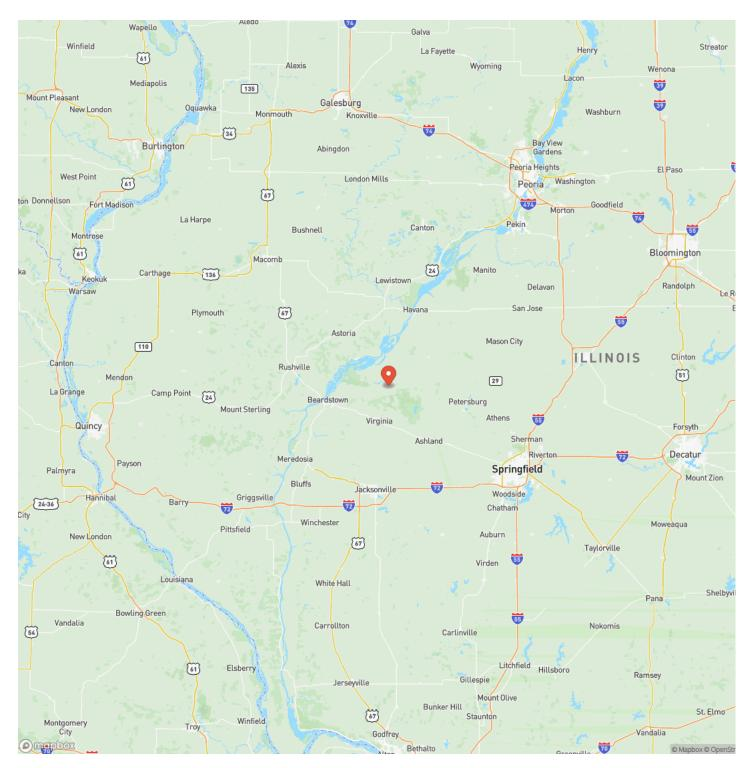
### Cass County Illinois 136+- acre hunting property Chandlerville, IL / Cass County











## **Locator Map**



# Satellite Map





### LISTING REPRESENTATIVE For more information contact:



Representative

Cabot Benton

**Mobile** (217) 371-2598

Email cbenton@legacylandco.com

Address

**City / State / Zip** Covington, IN 47932

### <u>NOTES</u>



|--|




### **DISCLAIMERS**

Information in this brochure is provided solely for information purposes and does not constitute an offer to sell or advertise real estate outside the states in which broker or agent licensed. The information presented has been obtained from sources deemed to be reliable, but is not guaranteed or warranted by the agent, broker, or the sellers of these properties. This offering is subject to errors, omissions, prior sale, price change, correction or withdrawal from the market without notice. All references to age, square footage, income, expenses, acreage, carrying capacity, and land classification, etc. are approximate. Prospective buyers are chargeable with and expected to conduct their own independent investigation of the information and the property and to rely only on those results. Sellers reserve the right to accept or reject any and all offers without liability to any buyer or cooperating broker.

Maps are provided for illustration purposes only, the accuracy is not warranted. Parcels on interactive maps are not adjusted to match aerial backgrounds. This information is for reference purposes only and is not a legal document. Data maps contain errors. The seller and seller's agent are making known to all potential buyers that there may be variations between the location of the existing fence lines and the legal description of the deeded property. Seller and seller's agent make no warranties with regard to the location of the fence lines in relationship to the deeded property lines, nor does the Seller make any warranties or representations with regard to the specific acreage contained within the fenced property lines. Seller is selling the property in an "as is" condition, which includes the location of the fences as they exist. Boundaries shown on the accompanying maps are approximate, based on county parcel data. The maps are not to scale. The accuracy of the maps is not guaranteed. Prospective buyers are encouraged to verify fence lines, deeded property lines and acreages using a licensed surveyor at their own expense.



Legacy Land Co LLC 903 Liberty St Covington, IN 47932 (765) 585-8207

