Skipperville Mini Farm Tract 3 County Road 65 Skipperville, AL 36374

\$160,000 28± Acres Dale County









SUMMARY

Address

County Road 65

City, State Zip

Skipperville, AL 36374

County

Dale County

Type

Undeveloped Land

Latitude / Longitude

31.535183 / -85.455531

Acreage

28

Price

\$160,000

Property Website

https://farmandforestbrokers.com/property/skipperville-minifarm-tract-3-dale-alabama/70155/









PROPERTY DESCRIPTION

This ±28 acre property in the G. W. Long School Zone near Skipperville has everything you need to build your dream home or use as a recreational retreat. The tract has frontage along paved County Road 65. Electricity has recently been run to the property. There is a newly installed entrance with a mulched home site and trails throughout. This tract has slightly rolling topography with approximately 12 year old pine plantations and a beautiful creek running through the property. This property is just a short 7 mile drive to Skipperville.



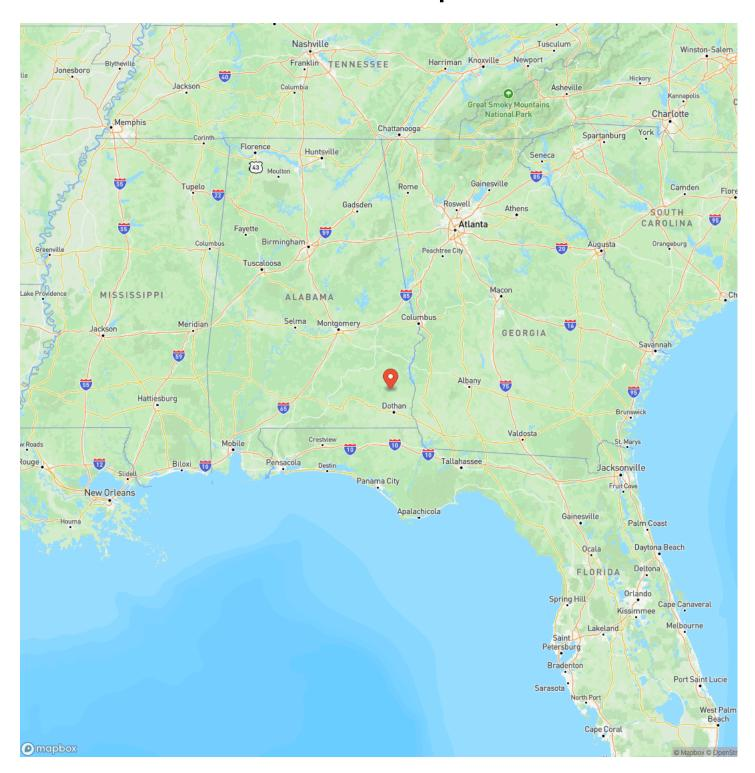






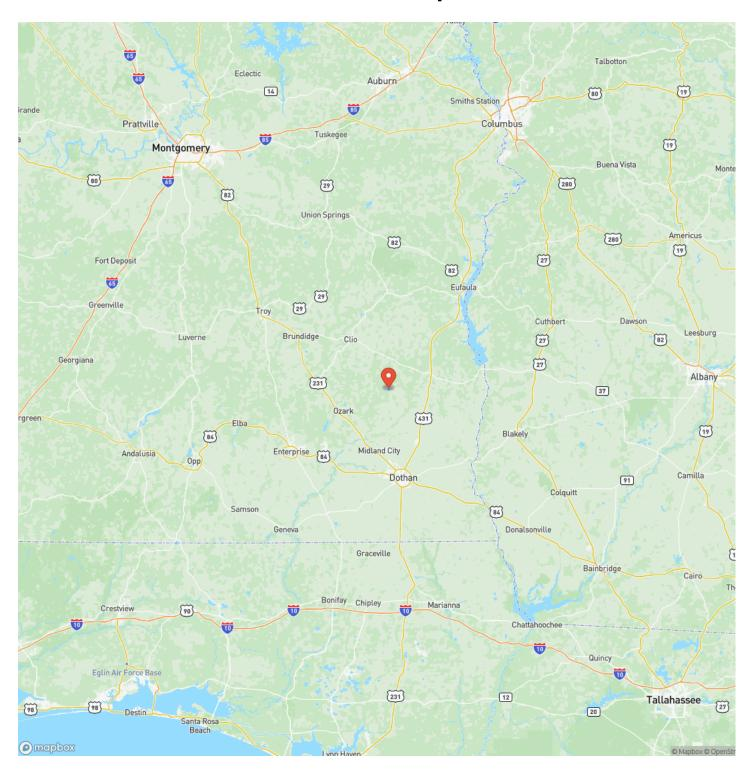


Locator Map



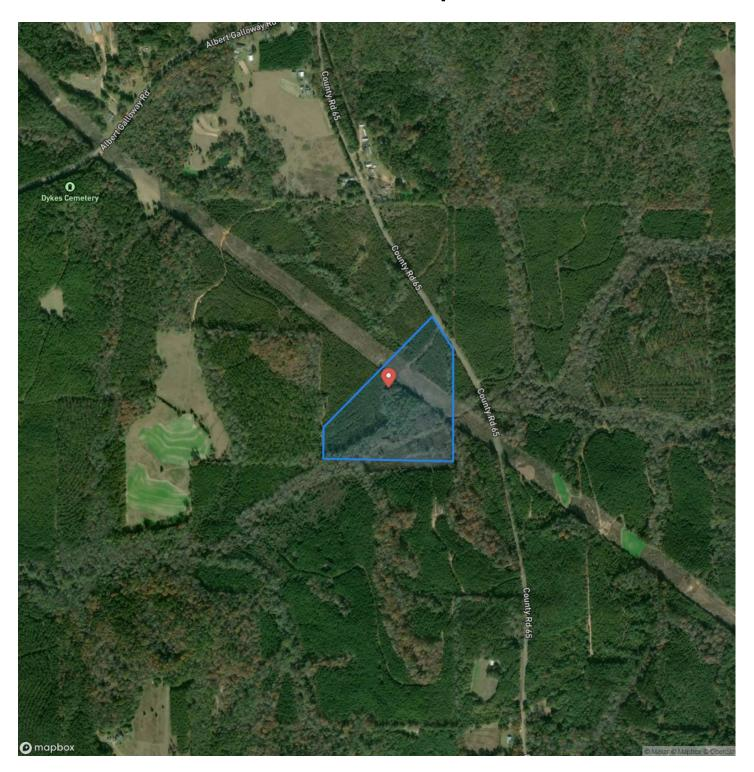


Locator Map





Satellite Map





LISTING REPRESENTATIVE For more information contact:



RepresentativeCalvin Perryman

Mobile

(334) 419-7277

Email

calvin@farmandforestbrokers.com

Address

City / State / Zip Centreville, AL 35042

NOTES		



<u>NOTES</u>		



DISCLAIMERS

Information in this brochure is provided solely for information purposes and does not constitute an offer to sell or advertise real estate outside the states in which broker or agent is licensed. The information presented has been obtained from sources deemed to be reliable, but is not guaranteed or warranted by the agent, broker, or the sellers of these properties. This offering is subject to errors, omissions, prior sale, price change, correction or withdrawal from the market without notice. All references to age, square footage, income, expenses, acreage, carrying capacity, and land classification, etc. are approximate. Prospective buyers are chargeable with and expected to conduct their own independent investigation of the information and the property and to rely only on those results. Sellers reserve the right to accept or reject any and all offers without liability to any buyer or cooperating broker.

Maps are provided for illustration purposes only, the accuracy is not warranted. Parcels on interactive maps are not adjusted to match aerial backgrounds. This information is for reference purposes only and is not a legal document. Data maps contain errors. The seller and seller's agent are making known to all potential buyers that there may be variations between the location of the existing fence lines and the legal description of the deeded property. Seller and seller's agent make no warranties with regard to the location of the fence lines in relationship to the deeded property lines, nor does the Seller make any warranties or representations with regard to the specific acreage contained within the property lines. Seller is selling the property in an "as is" condition. Boundaries shown on the accompanying maps are approximate, based on county parcel data. The maps are not to scale. The accuracy of the maps is not guaranteed. Prospective buyers are encouraged to verify fence lines, deeded property lines and acreages using a licensed surveyor at their own expense.



Farm & Forest Brokers 2244 Sherman Huey Road Centreville, AL 35042 (334) 247-2005 jonathangoode.com

