342 Punkin Ridge RD - La Jose - Clearfield - 55 +-342 Punkin Ridge Road La Jose, PA 15753

\$389,000 56± Acres Clearfield County







342 Punkin Ridge RD - La Jose - Clearfield - 55 +-La Jose, PA / Clearfield County

SUMMARY

Address

342 Punkin Ridge Road

City, State Zip

La Jose, PA 15753

County

Clearfield County

Туре

Farms, Hunting Land, Recreational Land, Timberland, Residential Property

Latitude / Longitude

40.741955 / -78.628774

Dwelling Square Feet

1596

Bedrooms / Bathrooms

1/1

Acreage

56

Price

\$389,000

Property Website

https://www.mossyoakproperties.com/property/342-punkin-ridge-rd-la-jose-clearfield-55-clearfield-pennsylvania/75786/









342 Punkin Ridge RD - La Jose - Clearfield - 55 +-La Jose, PA / Clearfield County

PROPERTY DESCRIPTION

56 +/- secluded acres in Chest Township, Clearfield County, Pennsylvania. Situated at the end of a private gated drive sits a well-maintained garage-style camp which is the perfect family getaway or hunters' paradise. This unique property offers the privacy that one seeks but also offers the luxury of all the amenities needed for comfort and relaxation. You can walk out the front door straight into the outdoors for endless hunting or recreation opportunities. One great feature of the camp includes a built-in security system to keep your valuables protected when you aren't at camp. The property itself is comprised of flat to rolling topography, medium to mature growth timber along with several smaller springs throughout the property.

Features of the Camp Include:

- · Open-concept living
- Kitchen, dining, living, and sleeping areas
- 1 full bath
- · Radiant floor heating throughout, along with mini split for heating and cooling
- Security shutters on all doors and windows
- Utilities on site well water, septic system, electric, 1,000-gallon propane tank
- 200-amp service

Features of the Property Include:

- 56 +/- total acres
- · Secluded setting
- Gated private drive
- Mostly wooded property with several small clearings with established food plots
- Great road frontage
- · Excellent deer and turkey hunting
- 2 tower stands onsite
- Property is enrolled in PA Clean and Green
- · Located near several areas for public hunting and fishing, along with well-known ATV parks nearby
- Approximately 15 minutes to Prince Gallitzin State Park; 8 minutes to Rock Run Recreational Area; 1 hour 55 minutes to Pittsburgh; 1 hour 9 minutes to Penn State; 54 minutes to DuBois; 2 hours 31 minutes to Harrisburg



342 Punkin Ridge RD - La Jose - Clearfield - 55 +-La Jose, PA / Clearfield County







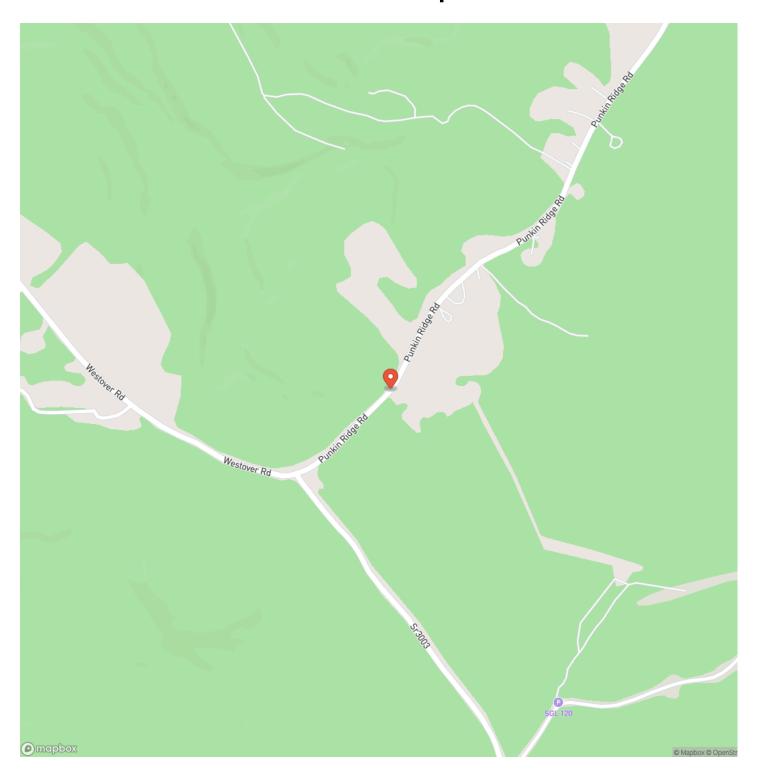






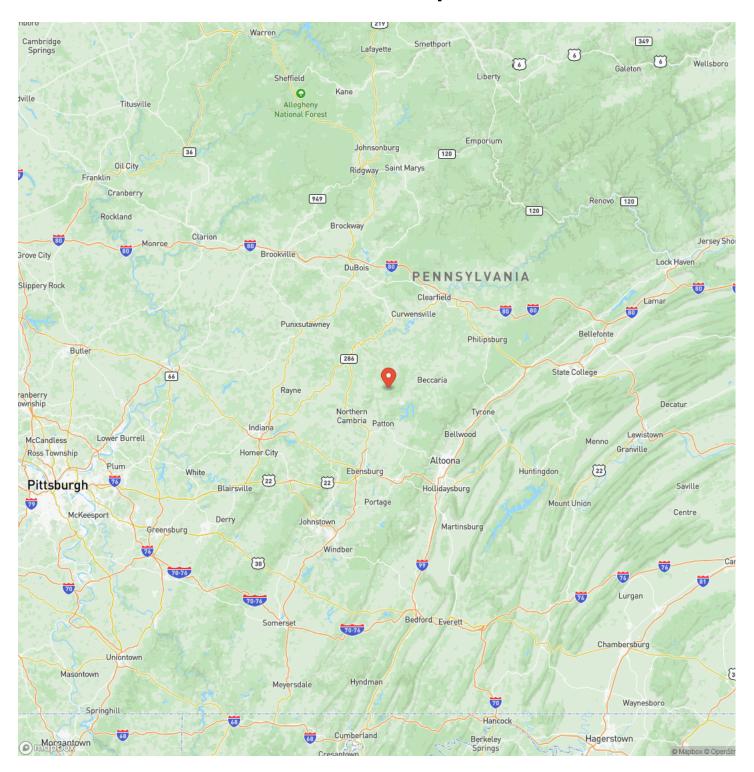


Locator Map






Locator Map





Satellite Map





342 Punkin Ridge RD - La Jose - Clearfield - 55 +- La Jose, PA / Clearfield County

LISTING REPRESENTATIVE For more information contact:



Representative

Logan Dominick

Mobile

(724) 875-4759

Office

(724) 678-1232

Email

Ldominick@mossyoakproperties.com

Address

511 Skyline Drive

City / State / Zip

Belle Vernon, PA 15012

| <u>NOTES</u> | | | |
|--------------|--|--|--|
| | | | |
| | | | |
| | | | |
| | | | |
| | | | |
| | | | |
| | | | |
| | | | |
| | | | |
| | | | |
| | | | |
| | | | |
| | | | |
| | | | |
| | | | |
| | | | |
| | | | |
| | | | |
| | | | |
| | | | |
| | | | |



| <u>NOTES</u> | |
|--------------|--|
| | |
| | |
| | |
| | |
| | |
| | |
| | |
| | |
| | |
| | |
| | |
| | |
| | |
| | |
| | |
| | |
| | |
| | |
| | |
| | |
| | |
| | |
| | |



DISCLAIMERS

Information in this brochure is provided solely for information purposes and does not constitute an offer to sell or advertise real estate outside the states in which broker or agent licensed. The information presented has been obtained from sources deemed to be reliable, but is not guaranteed or warranted by the agent, broker, or the sellers of these properties. This offering is subject to errors, omissions, prior sale, price change, correction or withdrawal from the market without notice. All references to age, square footage, income, expenses, acreage, carrying capacity, and land classification, etc. are approximate. Prospective buyers are chargeable with and expected to conduct their own independent investigation of the information and the property and to rely only on those results. Sellers reserve the right to accept or reject any and all offers without liability to any buyer or cooperating broker.

Maps are provided for illustration purposes only, the accuracy is not warranted. Parcels on interactive maps are not adjusted to match aerial backgrounds. This information is for reference purposes only and is not a legal document. Data maps contain errors. The seller and seller's agent are making known to all potential buyers that there may be variations between the location of the existing fence lines and the legal description of the deeded property. Seller and seller's agent make no warranties with regard to the location of the fence lines in relationship to the deeded property lines, nor does the Seller make any warranties or representations with regard to the specific acreage contained within the fenced property lines. Seller is selling the property in an "as is" condition, which includes the location of the fences as they exist. Boundaries shown on the accompanying maps are approximate, based on county parcel data. The maps are not to scale. The accuracy of the maps is not guaranteed. Prospective buyers are encouraged to verify fence lines, deeded property lines and acreages using a licensed surveyor at their own expense.



Mossy Oak Properties Pennsylvania Land Professionals
511 Skyline Dr.
Belle Vernon, PA 15012
(724) 678-1232
mossyoakproperties.com

