McKinney Livestock Corner 425 Wood Ridge Mckinney, TX 75071

\$1,390,000 9± Acres Collin County









SUMMARY

Address

425 Wood Ridge

City, State Zip

Mckinney, TX 75071

County

Collin County

Type

Undeveloped Land

Latitude / Longitude

33.219704 / -96.572906

Acreage

9

Price

\$1,390,000

Property Website

https://ranchrealestate.com/property/mckinney-livestock-corner-collin-texas/77161/









PROPERTY DESCRIPTION

This is the one you have been looking for. Nine combination acres with rolling hills, hardwoods, and creek frontage. Insulated shop with power, goat barn, pens, and chicken coop. Plenty of room for animals and several well situated homesites. 1200' approx. of road frontage and a hard corner round out the offering. Additional acreage available.







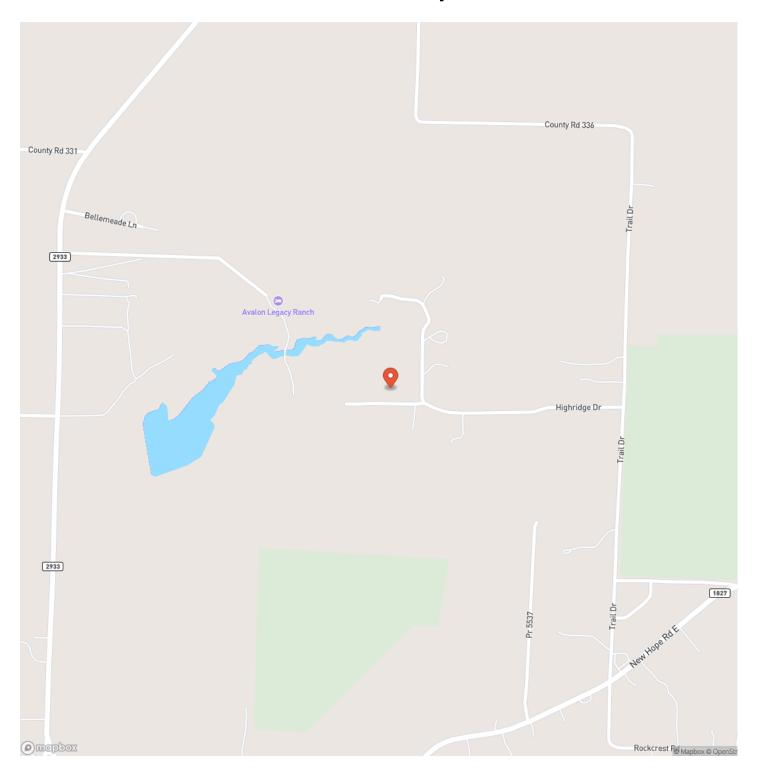






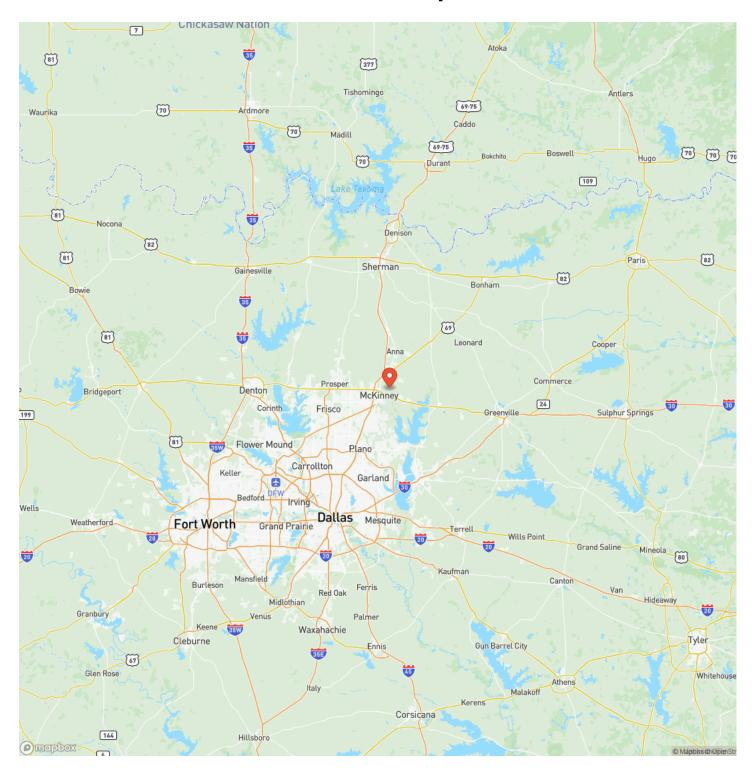


Locator Map



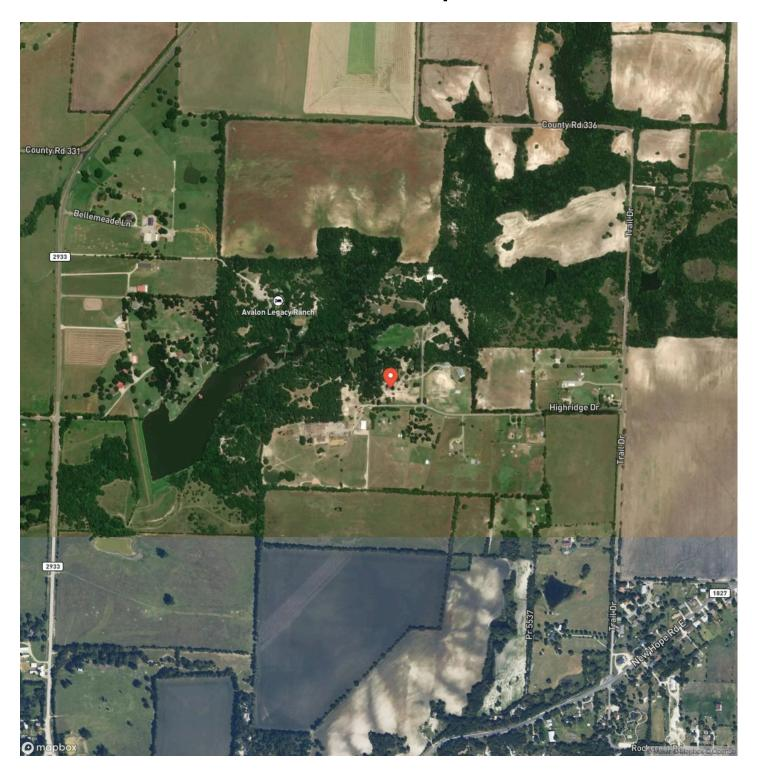


Locator Map





Satellite Map





LISTING REPRESENTATIVE For more information contact:



Representative

Robert Bong

Mobile

(214) 546-6254

Email

Robert@CapitolRanch.com

Address

City / State / Zip

Flower Mound, TX 75022

<u>NOTES</u>		



<u>IOTES</u>	
	_
	_
	_
	_



DISCLAIMERS

Information in this brochure is provided solely for information purposes and does not constitute an offer to sell or advertise real estate outside the states in which broker or agent licensed. The information presented has been obtained from sources deemed to be reliable, but is not guaranteed or warranted by the agent, broker, or the sellers of these properties. This offering is subject to errors, omissions, prior sale, price change, correction or withdrawal from the market without notice. All references to age, square footage, income, expenses, acreage, carrying capacity, and land classification, etc. are approximate. Prospective buyers are chargeable with and expected to conduct their own independent investigation of the information and the property and to rely only on those results. Sellers reserve the right to accept or reject any and all offers without liability to any buyer or cooperating broker.

Maps are provided for illustration purposes only, the accuracy is not warranted. Parcels on interactive maps are not adjusted to match aerial backgrounds. This information is for reference purposes only and is not a legal document. Data maps contain errors. The seller and seller's agent are making known to all potential buyers that there may be variations between the location of the existing fence lines and the legal description of the deeded property. Seller and seller's agent make no warranties with regard to the location of the fence lines in relationship to the deeded property lines, nor does the Seller make any warranties or representations with regard to the specific acreage contained within the fenced property lines. Seller is selling the property in an "as is" condition, which includes the location of the fences as they exist. Boundaries shown on the accompanying maps are approximate, based on county parcel data. The maps are not to scale. The accuracy of the maps is not guaranteed. Prospective buyers are encouraged to verify fence lines, deeded property lines and acreages using a licensed surveyor at their own expense.



Capitol Ranch Real Estate, LLC 12405 Schwartz Road Brenham, TX 77833 (979) 530-8866 www.RanchRealEstate.com

