
Lye Branch- 310 +/- acres Milldale Road Brookwood, AL 35444

\$1,165,362 310± Acres Tuscaloosa County







Lye Branch- 310 +/- acres Brookwood, AL / Tuscaloosa County

SUMMARY

Address

Milldale Road

City, State Zip

Brookwood, AL 35444

County

Tuscaloosa County

Type

Recreational Land, Timberland, Hunting Land

Latitude / Longitude

33.311378 / -87.216214

Acreage


310

Price


\$1,165,362

Property Website

https://farmandforestbrokers.com/property/lye-branch-310-acrestuscaloosa-alabama/75779/









PROPERTY DESCRIPTION

The Lye Branch Tract is 310 +/- acres of hunting and timberland for sale near Brookwood, in Tuscaloosa County, Alabama. The land has been used primarily for timber production and leased for recreation and deer hunting. The timber consists of various ages of loblolly pines. A good network of roads and trails leads throughout the property. The land has paved road frontage on Milldale Road, and is easilly accessed from Interstate 20/59. The Louisville Nashville Railroad joins the property on the west side. There are several food plots located through the tract to provide good spots for deer hunting. Any hunting stands on the property belong to the lessess, and will not convey with the sale.

Legal Description- The Lye Branch property consists of 310 acres +/- located in 3 separate tax parcels. The land is located in Township 20S, Range 7W, Section 13. The tax parcel numbers for the Tuscaloosa County Tax Assessor are 23-01-12-0-000-001.000, 23-01-01-0-000-010.000, & 23-01-12-0-000-009.00.

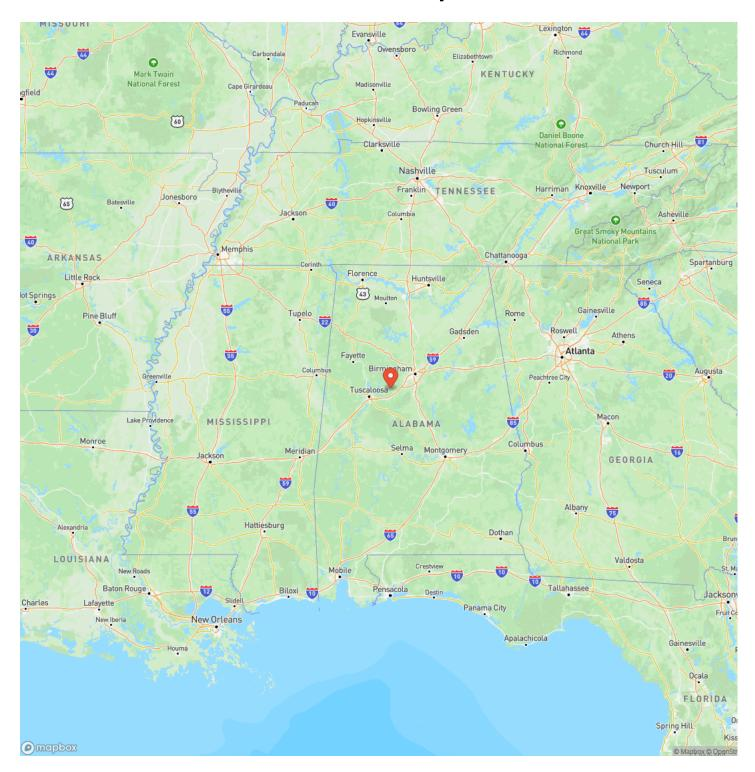
Location- This property is easily accessible from Exit 100 off Interstate 20/59, and following Highway 216 west to Milldale Road. The property is conveniently located between Tuscaloosa and Birmingham, and it would be easy to slip out of the city down for a morning or afternoon hunt. The land is located 23 miles from Bryant Denny Stadium in Tuscaloosa, 26 miles to Bessemer, 39 miles to Birmingham, and 137 miles to Huntsville. Showings are by appointment only please, so please call to scheule your visit to this property.





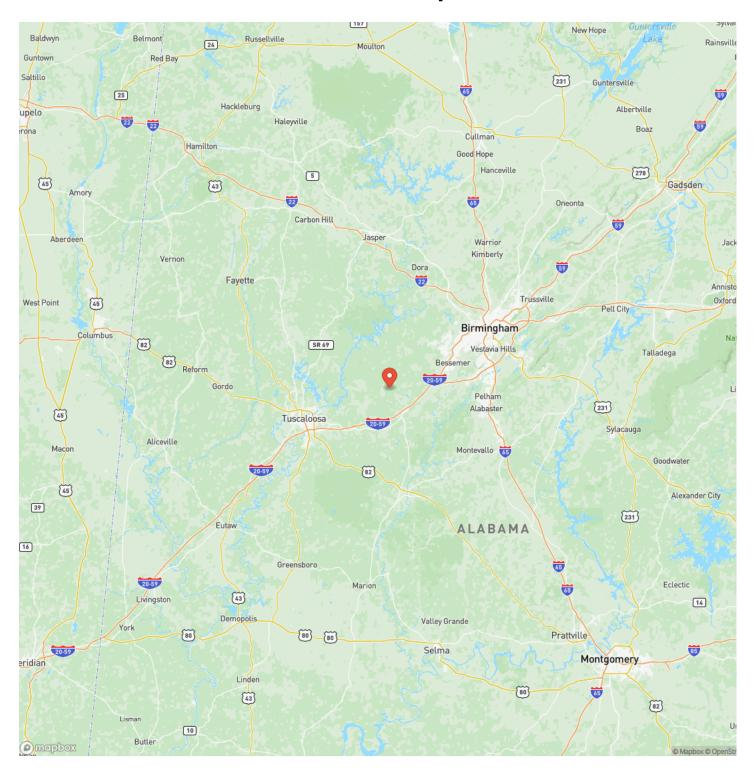


Locator Map





Locator Map





Satellite Map





Lye Branch- 310 +/- acres Brookwood, AL / Tuscaloosa County

LISTING REPRESENTATIVE For more information contact:



Representative

Shaun Lee

Mobile

(205) 361-5002

Emai

shaun@farmandforestbrokers.com

Address

City / State / Zip

Centreville, AL 35042

<u>NOTES</u>		



<u>NOTES</u>		
_		



DISCLAIMERS

Information in this brochure is provided solely for information purposes and does not constitute an offer to sell or advertise real estate outside the states in which broker or agent is licensed. The information presented has been obtained from sources deemed to be reliable, but is not guaranteed or warranted by the agent, broker, or the sellers of these properties. This offering is subject to errors, omissions, prior sale, price change, correction or withdrawal from the market without notice. All references to age, square footage, income, expenses, acreage, carrying capacity, and land classification, etc. are derived from sources believed to be accurate, but are approximate. Prospective buyers are chargeable with and expected to conduct their own independent investigation of the information and the property and to rely only on those results. Sellers reserve the right to accept or reject any and all offers without liability to any buyer or cooperating broker.

Maps are provided for illustration purposes only, the accuracy is not warranted. Parcels on interactive maps are not adjusted to match aerial backgrounds. This information is for reference purposes only and is not a legal document. Data maps contain errors. The seller and seller's agent are making known to all potential buyers that there may be variations between the location of the existing boundary lines and the legal description of the deeded property. Seller and seller's agent make no warranties with regard to the location of the boundary lines in relationship to the deeded property lines, nor does the Seller make any warranties or representations with regard to the specific acreage contained within the property lines. Seller is selling the property in an "as is" condition. Boundaries shown on the accompanying maps are approximate, based on county parcel data. The maps are not to scale. The accuracy of the maps is not guaranteed. Prospective buyers are encouraged to verify fence lines, deeded property lines and acreages using a licensed surveyor at their own expense.



Farm & Forest Brokers 155 Birmingham Road Centreville, AL 35042 (205) 340-3946 farmandforestbrokers.com/

