Crawford County, Wisconsin 68 Acres 53040 Morovits Hollow Rd Wauzeka, WI 53826

\$549,500 68± Acres Crawford County







MORE INFO ONLINE:

Crawford County, Wisconsin 68 Acres Wauzeka, WI / Crawford County

SUMMARY

Address 53040 Morovits Hollow Rd

City, State Zip Wauzeka, WI 53826

County Crawford County

Type Farms, Hunting Land, Ranches, Recreational Land

Latitude / Longitude 43.171163 / -90.925789

Acreage 68

Price \$549,500

Property Website

https://landguys.com/property/crawford-county-wisconsin-68acres-crawford-wisconsin/75112/








PROPERTY DESCRIPTION

(SALE PENDING)-For the serious deer hunter or outdoor enthusiast, this property has a lot to offer and is ready to enjoy. As soon as you enter the gate, you'll notice the vision and care that has been put into this place. Established clover food plots, blinds, stands for any wind, access trails and more! Located in the valley is a cozy, low-maintenance metal sided cabin with loft. Enjoy campfires in the summer or warm up around the woodstove in November. For storage, there is a pole barn with concrete floor. The property lays huge at nearly 1-mile from end to end, it feels and hunts much bigger than 68 acres. Multiple oak ridges with thick undergrowth make for exceptional deer holding power. Head uphill from the cabin on the well-maintained ridge roads where you'll come to the main food plot. Surroundec by switchgrass and peppered with numerous productive apple trees, this "boomerang" shaped clover/alfalfa plot is a deer magnet. The high-end Zero 4 Outdoors blind is designed for close range bow shots, but doesn't sacrifice long range views stretching to a wildlife ponc in the valley 175-yards away. For low-impact hunting access, meet the "stairway to heaven," a walking trail that comes up the ridge directly from the cabin. With a west wind, you can access the box blind or multiple stands with the wind in your face and you do not need to dive through the middle. On the north end of the property is a smaller staging food plot. Tuck into the branchy oak overlooking this plot, in a stand that just calls to the bow hunter. Each tree stand is enhanced with a water hole, vine scrape or both. The south end features another valley food plot doubling as a 100-yard range. This is truly a sportsman's paradise. Quality bucks and turkeys roam these hills (see trail camera photos) and miles of Class 1 trout streams (see trout photos) are just a short drive away. Schedule a showing and make your Driftless dreams a reality.

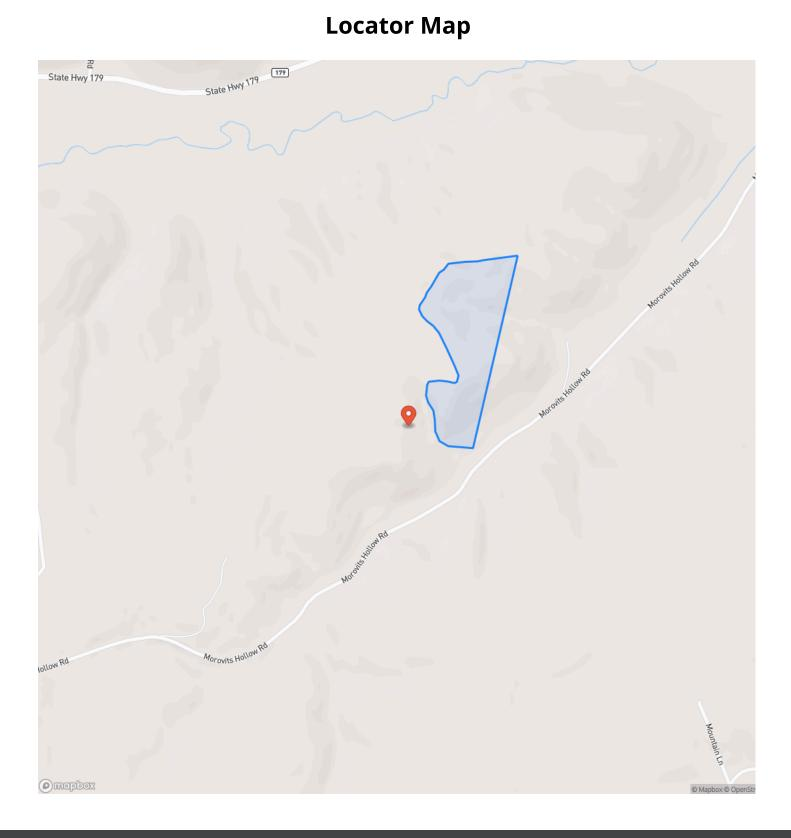
KEY FEATURES

- Off grid cabin and pole barn with concrete floor
- Enrolled in MFL Closed, significant future Walnut timber value
- Sleeper trout fishing and Kickapoo River nearby
- 20 minutes to Boscobel, 2 hours to Madison

Crawford County, Wisconsin 68 Acres Wauzeka, Wl / Crawford County

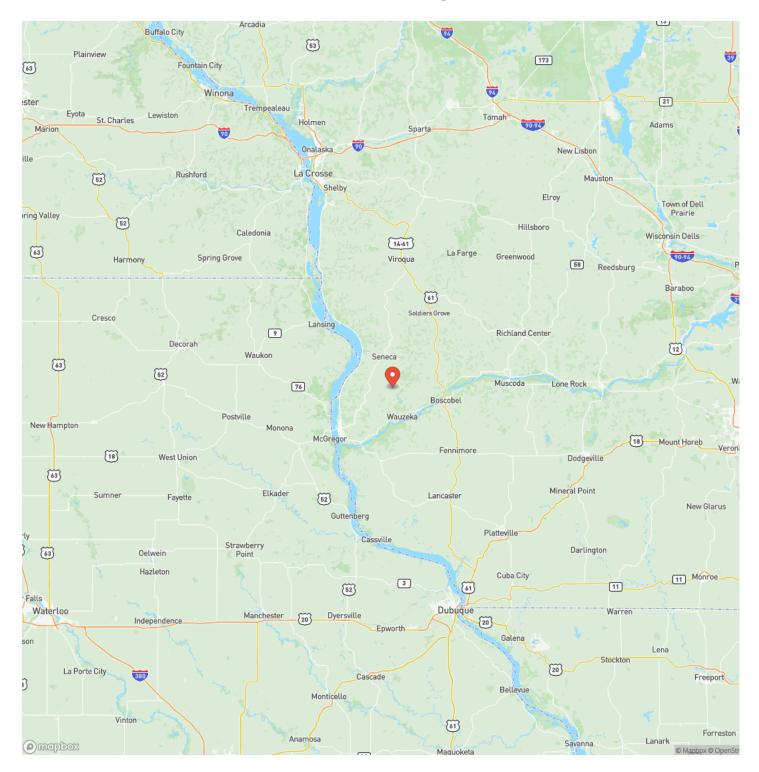


MORE INFO ONLINE:



MORE INFO ONLINE:

Locator Map



MORE INFO ONLINE:

Satellite Map



LISTING REPRESENTATIVE For more information contact:



Representative

Justin Bernklau

Mobile (262) 309-2171

Email justin@landguys.com

Address

City / State / Zip Dodgeville, WI 53533

<u>NOTES</u>

MORE INFO ONLINE:

|--|

MORE INFO ONLINE:

DISCLAIMERS

Information in this brochure is provided solely for information purposes and does not constitute an offer to sell or advertise real estate outside the states in which broker or agent licensed. The information presented has been obtained from sources deemed to be reliable, but is not guaranteed or warranted by the agent, broker, or the sellers of these properties. This offering is subject to errors, omissions, prior sale, price change, correction or withdrawal from the market without notice. All references to age, square footage, income, expenses, acreage, carrying capacity, and land classification, etc. are approximate. Prospective buyers are chargeable with and expected to conduct their own independent investigation of the information and the property and to rely only on those results. Sellers reserve the right to accept or reject any and all offers without liability to any buyer or cooperating broker.

Maps are provided for illustration purposes only, the accuracy is not warranted. Parcels on interactive maps are not adjusted to match aerial backgrounds. This information is for reference purposes only and is not a legal document. Data maps contain errors. The seller and seller's agent are making known to all potential buyers that there may be variations between the location of the existing fence lines and the legal description of the deeded property. Seller and seller's agent make no warranties with regard to the location of the fence lines in relationship to the deeded property lines, nor does the Seller make any warranties or representations with regard to the specific acreage contained within the fenced property lines. Seller is selling the property in an "as is" condition, which includes the location of the fences as they exist. Boundaries shown on the accompanying maps are approximate, based on county parcel data. The maps are not to scale. The accuracy of the maps is not guaranteed. Prospective buyers are encouraged to verify fence lines, deeded property lines and acreages using a licensed surveyor at their own expense.

MORE INFO ONLINE:

LandGuys 4331 Conestoga Dr Springfield, IL 62711 (217) 899-1240 www.landguys.com

MORE INFO ONLINE: