7901 E Green Lane 7901 E Green Lane Terre Haute, IN 47802 **\$104,900** 2.890± Acres Vigo County









SUMMARY

Address

7901 E Green Lane

City, State Zip

Terre Haute, IN 47802

County

Vigo County

Type

Residential Property

Latitude / Longitude

39.330354 / -87.294835

Dwelling Square Feet

770

Bedrooms / Bathrooms

2/1

Acreage

2.890

Price

\$104,900

Property Website

https://legacylandco.com/property/7901-e-green-lane-vigo-indiana/77561/









PROPERTY DESCRIPTION

Nestled on almost 3 acres of peaceful wooded land, this cozy 2-bedroom, 1-bathroom mobile home offers the perfect blend of comfort and tranquility. The home features a spacious living area and a functional layout. The property provides plenty of space for outdoor activities, gardening, or even future expansion. All appliances included plus washer/dryer, vinyl flooring was updated in 2022. With its serene wooded surroundings and walking distance access to the 80 acre lake, this home is a wonderful retreat from the hustle and bustle of everyday life, yet conveniently located to nearby amenities. Don't miss the opportunity to own this charming property and enjoy

all it has to offer!








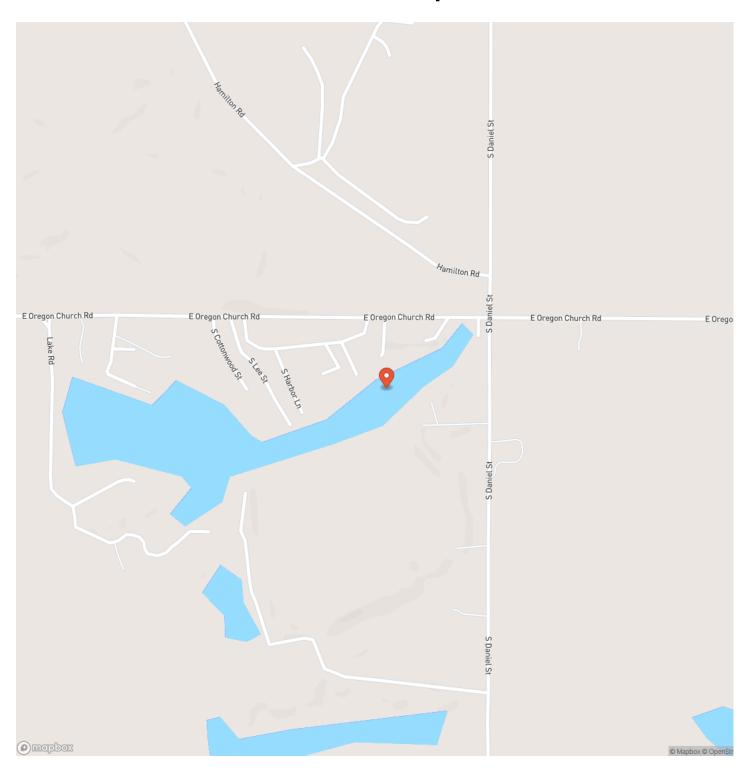






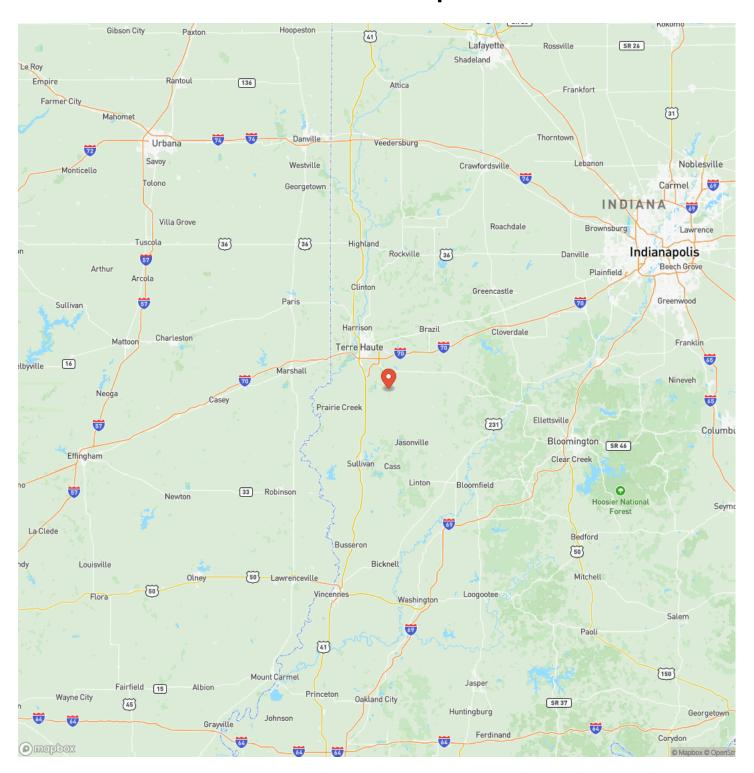


Locator Map





Locator Map





Satellite Map





LISTING REPRESENTATIVE For more information contact:



Representative

Haley Lindley

Mobile

(812) 870-7687

Email

hlindley@legacylandco.com

Address

City / State / Zip

Terre Haute, IN 47807

NOTES		



<u>NOTES</u>	
	_
	_



DISCLAIMERS

Information in this brochure is provided solely for information purposes and does not constitute an offer to sell or advertise real estate outside the states in which broker or agent licensed. The information presented has been obtained from sources deemed to be reliable, but is not guaranteed or warranted by the agent, broker, or the sellers of these properties. This offering is subject to errors, omissions, prior sale, price change, correction or withdrawal from the market without notice. All references to age, square footage, income, expenses, acreage, carrying capacity, and land classification, etc. are approximate. Prospective buyers are chargeable with and expected to conduct their own independent investigation of the information and the property and to rely only on those results. Sellers reserve the right to accept or reject any and all offers without liability to any buyer or cooperating broker.

Maps are provided for illustration purposes only, the accuracy is not warranted. Parcels on interactive maps are not adjusted to match aerial backgrounds. This information is for reference purposes only and is not a legal document. Data maps contain errors. The seller and seller's agent are making known to all potential buyers that there may be variations between the location of the existing fence lines and the legal description of the deeded property. Seller and seller's agent make no warranties with regard to the location of the fence lines in relationship to the deeded property lines, nor does the Seller make any warranties or representations with regard to the specific acreage contained within the fenced property lines. Seller is selling the property in an "as is" condition, which includes the location of the fences as they exist. Boundaries shown on the accompanying maps are approximate, based on county parcel data. The maps are not to scale. The accuracy of the maps is not guaranteed. Prospective buyers are encouraged to verify fence lines, deeded property lines and acreages using a licensed surveyor at their own expense.



Legacy Land Co LLC 903 Liberty St Covington, IN 47932 (765) 585-8207

