24 Acres | T-16 | Saron | Joskey Dykes Rd Joskey Dykes Rd Nancy, TX 75980

\$150,480 24± Acres Angelina County









24 Acres | T-16 | Saron | Joskey Dykes Rd Nancy, TX / Angelina County

SUMMARY

Address

Joskey Dykes Rd

City, State Zip

Nancy, TX 75980

County

Angelina County

Туре

Undeveloped Land, Timberland, Hunting Land, Recreational Land

Latitude / Longitude

31.0812271049 / -94.4762971903

Acreage

24

Price


\$150,480

Property Website

https://homelandprop.com/property/24-acres-t-16-saron-joskey-dykes-rd-angelina-texas/73845/










PROPERTY DESCRIPTION


1st time open market offering! Secluded community with low traffic securing privacy and quiet surroundings. Good county maintained roads, electricity available by extension. A good selection of sizes and trees. Good soils. Good access/frontage.







Locator Map






Locator Map






Satellite Map





24 Acres | T-16 | Saron | Joskey Dykes Rd Nancy, TX / Angelina County

LISTING REPRESENTATIVE For more information contact:



Representative

Andy Flack

Mobile

(936) 295-2500

Email

agents@homelandprop.com

Address

1600 Normal Park Dr

City / State / Zip

Huntsville, TX 77340

<u>NOTES</u>			



<u>NOTES</u>	



DISCLAIMERS

Information in this brochure is provided solely for information purposes and does not constitute an offer to sell or advertise real estate outside the states in which broker or agent licensed. The information presented has been obtained from sources deemed to be reliable, but is not guaranteed or warranted by the agent, broker, or the sellers of these properties. This offering is subject to errors, omissions, prior sale, price change, correction or withdrawal from the market without notice. All references to age, square footage, income, expenses, acreage, carrying capacity, and land classification, etc. are approximate. Prospective buyers are chargeable with and expected to conduct their own independent investigation of the information and the property and to rely only on those results. Sellers reserve the right to accept or reject any and all offers without liability to any buyer or cooperating broker.

Maps are provided for illustration purposes only, the accuracy is not warranted. Parcels on interactive maps are not adjusted to match aerial backgrounds. This information is for reference purposes only and is not a legal document. Data maps contain errors. The seller and seller's agent are making known to all potential buyers that there may be variations between the location of the existing fence lines and the legal description of the deeded property. Seller and seller's agent make no warranties with regard to the location of the fence lines in relationship to the deeded property lines, nor does the Seller make any warranties or representations with regard to the specific acreage contained within the fenced property lines. Seller is selling the property in an "as is" condition, which includes the location of the fences as they exist. Boundaries shown on the accompanying maps are approximate, based on county parcel data. The maps are not to scale. The accuracy of the maps is not guaranteed. Prospective buyers are encouraged to verify fence lines, deeded property lines and acreages using a licensed surveyor at their own expense.



HomeLand Properties, Inc. 1600 Normal Park Dr. Huntsville, TX 77340 (936) 295-2500 www.homelandprop.com

