Western Hinds Big Black 398 6083 Smith Station Rd Edwards, MS 39066

\$1,791,000 398± Acres Hinds County





MORE INFO ONLINE:

Western Hinds Big Black 398 Edwards, MS / Hinds County

<u>SUMMARY</u>

Address 6083 Smith Station Rd

City, State Zip Edwards, MS 39066

County Hinds County

Type Hunting Land, Recreational Land, Timberland

Latitude / Longitude 32.298487 / -90.664374

Taxes (Annually) 3530

Acreage 398

Price \$1,791,000

Property Website

https://swapaland.com/property/western-hinds-big-black-398hinds-mississippi/76517/









MORE INFO ONLINE:

PROPERTY DESCRIPTION

This is a chance to own land on the Big Black River in western Hinds County, an area that seldom sees this type of property become available. Everyone knows that land near the Big Black commonly produces large whitetail bucks. But this area, in general, is extra special. Surrounded mostly by large, multigenerational landowners and scattered production agriculture, this property has advantages not even seen by properties located along other stretches of the Big Black.

Most of the land is classic river bottom hardwood timber. Numerous hardwood tree species, including many typical bottomland oak varieties, are found throughout the woods. Subtle elevation changes and occasional drainages add lots of character and hunting set-up opportunities. Plenty of switch cane and dewberry thickets along with an occasional blow down and scattered brushy areas offer lots of hiding places for deer. A beautiful slough with mature cypress and Tupelo Gum is a bonus and should provide sporadic duck hunting opportunities. The main woods road runs west through the center all the way to a potential campsite overlooking the river. Not far from there is an old cabin that could be enhanced into an off-grid camp, a perfect quiet spot to enjoy a sunset. There is even about 30 acres of open land toward the east side, much of which has been row-cropped up to now. This adds another element which would allow you to plant more wildlife food or convert it into some other wildlife habitat component.

This place has lots of potential. A strategic timber harvest to allow a little more sunlight to the forest floor in a few areas would supercharge this land's game holding ability and fine tune hunting set up. This, together with meshing in some larger food plots, would be solid land management practices for anyone wanting to improve land to get the most from it. Every time I have visited this land, the number of tracks, trails, and overall deer sign was well above average. During the last visit, we even saw a good number of gobbler tracts. We are honored to work with a property of this caliber. We get excited every time we get to visit it. It's just something about being in the river bottom along the Big Black.

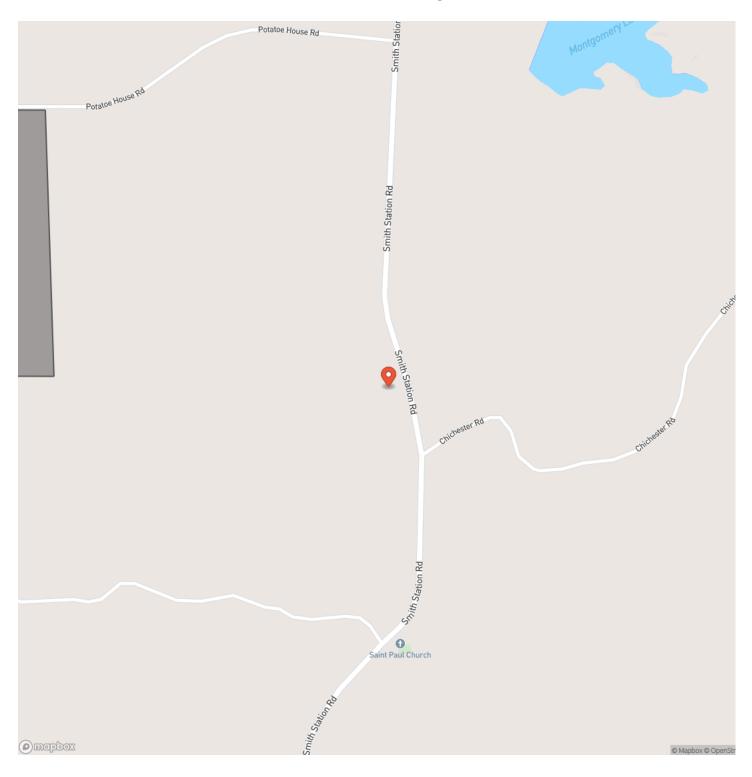






MORE INFO ONLINE:

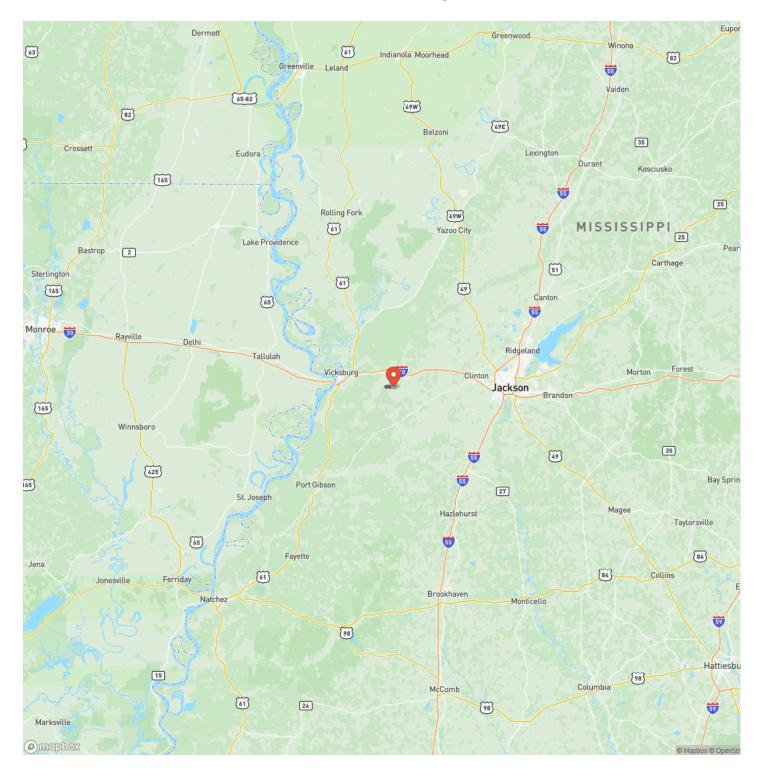
Locator Map





MORE INFO ONLINE:

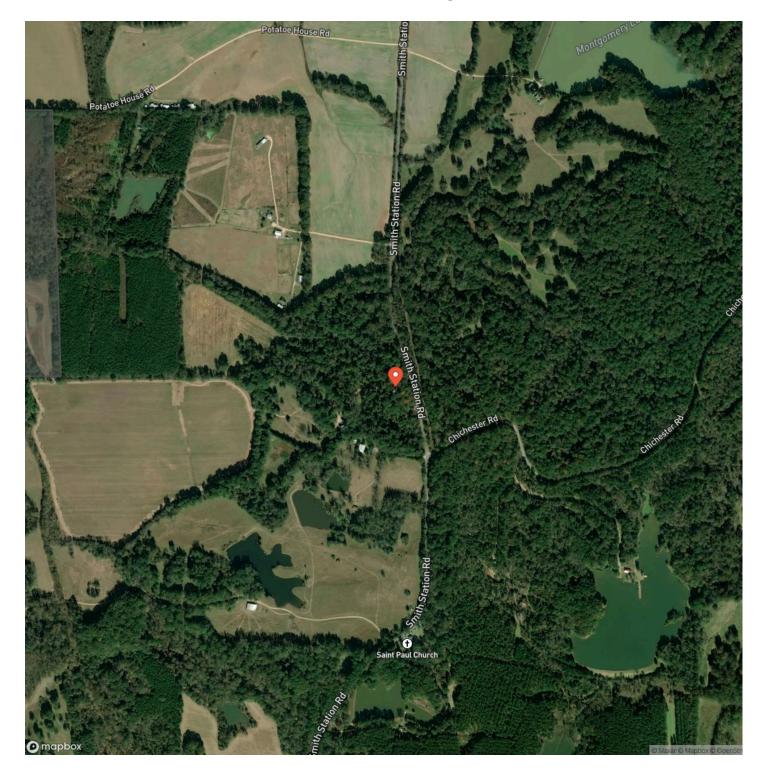
Locator Map





MORE INFO ONLINE:

Satellite Map





MORE INFO ONLINE:

LISTING REPRESENTATIVE For more information contact:



Representative

Chipper Gibbes

Mobile (601) 248-8984

Email Chipper.Gibbes@swapaland.com

Address

City / State / Zip Learned, MS 39154

<u>NOTES</u>



MORE INFO ONLINE:

| | | |
|------|------|--|
| | | |
| | | |
| | | |
| | | |
| | | |
| | | |
| | | |
| | | |
| | | |
| | | |
| | | |
| | | |
| | | |
| | | |
| | | |
| | | |
| | | |
| | | |
| | | |
| | | |
| | | |
| | | |
| | | |
| | | |
| | | |
| | | |
| | | |
| | | |
| | | |
| | | |
| | | |
| | | |
| | | |
| | | |
| | | |
| | | |
| | | |
| | | |
| | | |
| | | |
| | | |
| | | |
| | | |
| | | |
| | | |
| | | |
| | | |
| | | |
| | | |
| | | |
| | | |
| | | |
| | | |
| | | |
| | | |
| | | |
| | | |
| | | |
| | | |



MORE INFO ONLINE:

DISCLAIMERS

Information in this brochure is provided solely for information purposes and does not constitute an offer to sell or advertise real estate outside the states in which broker or agent licensed. The information presented has been obtained from sources deemed to be reliable, but is not guaranteed or warranted by the agent, broker, or the sellers of these properties. This offering is subject to errors, omissions, prior sale, price change, correction or withdrawal from the market without notice. All references to age, square footage, income, expenses, acreage, carrying capacity, and land classification, etc. are approximate. Prospective buyers are chargeable with and expected to conduct their own independent investigation of the information and the property and to rely only on those results. Sellers reserve the right to accept or reject any and all offers without liability to any buyer or cooperating broker.

Maps are provided for illustration purposes only, the accuracy is not warranted. Parcels on interactive maps are not adjusted to match aerial backgrounds. This information is for reference purposes only and is not a legal document. Data maps contain errors. The seller and seller's agent are making known to all potential buyers that there may be variations between the location of the existing fence lines and the legal description of the deeded property. Seller and seller's agent make no warranties with regard to the location of the fence lines in relationship to the deeded property lines, nor does the Seller make any warranties or representations with regard to the specific acreage contained within the fenced property lines. Seller is selling the property in an "as is" condition, which includes the location of the fences as they exist. Boundaries shown on the accompanying maps are approximate, based on county parcel data. The maps are not to scale. The accuracy of the maps is not guaranteed. Prospective buyers are encouraged to verify fence lines, deeded property lines and acreages using a licensed surveyor at their own expense.



MORE INFO ONLINE:

SWAPA Land, LLC PO Box 2057 Learned, MS 39154 (601) 850-2878 www.swapaland.com



MORE INFO ONLINE: